

SCHEDULE OF JOINERY BLOCK NAME NAME

D1

A (A)

SCHEDULE OF	JOINERY:			
BLOCK NAME	NAME	LENGTH	HEIGHT	NOS
A (A)	W1	2.00	1.20	19

LENGTH

1.00

HEIGHT

2.10

NOS

04

UnitBUA Table for Block :A (A)

FLOOR	Name	UnitBUA Type	UnitBUA Area	Carpet Area	No. of Rooms	No. of Tenement
GROUND FLOOR PLAN	SPLIT 1	FLAT	85.68	85.68	1	1
FIRST FLOOR PLAN	SPLIT 1	FLAT	0.00	0.00	3	0
SECOND FLOOR PLAN	SPLIT 1	FLAT	0.00	0.00	2	0
Total:	-	-	85.68	85.68	6	1

	l otal :		
Parking C	heck (Tabl	e 7b)	

Vehicle Type	Re	qd.	
	No.	Area (Sq.mt.)	
Car	1	13.75	
Total Car	1	13.75	
TwoWheeler	-	13.75	
Other Parking	-	-	
Total		27.50	24.9

FAR & Tenement Details

Block	No. of Same Bldg	Total Built Up Area (Sq.mt.)	Deductions (Area in So	
			StairCase	Parkin
A (A)	1	132.42	14.51	24
Grand Total:	1	132.42	14.51	24

Approval Condition :

This Plan Sanction is issued subject to the following conditions :

1.The sanction is accorded for.

a).Consisting of 'Block - A (A) Wing - A-1 (A) Consisting of STILT, GF+2UF'.

2. The sanction is accorded for Plotted Resi development A (A) only. The use of the building shall not deviate to any other use. 3.Car Parking reserved in the plan should not be converted for any other purpose.

4.Development charges towards increasing the capacity of water supply, sanitary and power main has to be paid to BWSSB and BESCOM if any.

5. Necessary ducts for running telephone cables, cubicles at ground level for postal services & space for dumping garbage within the premises shall be provided.

6. The applicant shall construct temporary toilets for the use of construction workers and it should be demolished after the construction. 7. The applicant shall INSURE all workmen involved in the construction work against any accident

/ untoward incidents arising during the time of construction. 8. The applicant shall not stock any building materials / debris on footpath or on roads or on drains. The debris shall be removed and transported to near by dumping yard.

9. The applicant / builder is prohibited from selling the setback area / open spaces and the common facility areas, which shall be accessible to all the tenants and occupants. 10. The applicant shall provide a space for locating the distribution transformers & associated

equipment as per K.E.R.C (Es& D) code leaving 3.00 mts. from the building within the premises. 11. The applicant shall provide a separate room preferably 4.50 x 3.65 m in the basement for installation of telecom equipment and also to make provisions for telecom services as per Bye-law No.

12. The applicant shall maintain during construction such barricading as considered necessary to prevent dust, debris & other materials endangering the safety of people / structures etc. in & around the site.

13.Permission shall be obtained from forest department for cutting trees before the commencement 14.License and approved plans shall be posted in a conspicuous place of the licensed premises. The

building license and the copies of sanctioned plans with specifications shall be mounted on a frame and displayed and they shall be made available during inspections.

15.If any owner / builder contravenes the provisions of Building Bye-laws and rules in force, the Architect / Engineer / Supervisor will be informed by the Authority in the first instance, warned in the second instance and cancel the registration if the same is repeated for the third time. 16.Technical personnel, applicant or owner as the case may be shall strictly adhere to the duties and responsibilities specified in Schedule - IV (Bye-law No. 3.6) under sub section IV-8 (e) to (k). 17. The building shall be constructed under the supervision of a registered structural engineer.

18.On completion of foundation or footings before erection of walls on the foundation and in the case of columnar structure before erecting the columns "COMMENCEMENT CERTIFICATE" shall be obtained. 19.Construction or reconstruction of the building should be completed before the expiry of five years from the date of issue of license & within one month after its completion shall apply for permission to occupy the building. 20.The building should not be occupied without obtaining "OCCUPANCY CERTIFICATE" from the

competent authority. 21.Drinking water supplied by BWSSB should not be used for the construction activity of the

22. The applicant shall ensure that the Rain Water Harvesting Structures are provided & maintained in good repair for storage of water for non potable purposes or recharge of ground water at all

times having a minimum total capacity mentioned in the Bye-law 32(a). 23. The building shall be designed and constructed adopting the norms prescribed in National Building Code and in the "Criteria for earthquake resistant design of structures" bearing No. IS 1893-2002 published by the Bureau of Indian Standards making the building resistant to earthquake.

24. The applicant should provide solar water heaters as per table 17 of Bye-law No. 29 for the 25.Facilities for physically handicapped persons prescribed in schedule XI (Bye laws - 31) of Building bye-laws 2003 shall be ensured.

26. The applicant shall provide at least one common toilet in the ground floor for the use of the visitors / servants / drivers and security men and also entrance shall be approached through a ramp for the Physically Handicapped persons together with the stepped entry.

27. The Occupancy Certificate will be considered only after ensuring that the provisions of conditions vide SI. No. 23, 24, 25 & 26 are provided in the building. 28. The applicant shall ensure that no inconvenience is caused to the neighbors in the vicinity of

construction and that the construction activities shall stop before 10.00 PM and shall not resume the work earlier than 7.00 AM to avoid hindrance during late hours and early morning hours.

29.Garbage originating from Apartments / Commercial buildings shall be segregated into organic and inorganic waste and should be processed in the Recycling processing unit ----- k.g capacity installed at site for its re-use / disposal (Applicable for Residential units of 20 and above and 2000 Sqm and above built up area for Commercial building).

30. The structures with basement/s shall be designed for structural stability and safety to ensure for soil stabilization during the course of excavation for basement/s with safe design for retaining walls and super structure for the safety of the structure as well as neighboring property, public roads and footpaths, and besides ensuring safety of workman and general public by erecting safe barricades.

32. Traffic Management Plan shall be obtained from Traffic Management Consultant for all high rise structures which shall be got approved from the Competent Authority if necessary. 33. The Owner / Association of high-rise building shall obtain clearance certificate from Karnataka Fire and Emergency Department every Two years with due inspection by the department regarding working condition of Fire Safety Measures installed. The certificate should be produced to the Corporation and shall get the renewal of the permission issued once in Two years.

31.Sufficient two wheeler parking shall be provided as per requirement.

34. The Owner / Association of high-rise building shall get the building inspected by empaneled agencies of the Karnataka Fire and Emergency Department to ensure that the equipment's installed are in good and workable condition, and an affidavit to that effect shall be submitted to the Corporation and Fire Force Department every year.

35. The Owner / Association of high-rise building shall obtain clearance certificate from the Electrical Inspectorate every Two years with due inspection by the Department regarding working condition of Electrical installation / Lifts etc., The certificate should be produced to the BBMP and shall get the renewal of the permission issued that once in Two years.

36. The Owner / Association of the high-rise building shall conduct two mock - trials in the building , one before the onset of summer and another during the summer and assure complete safety in respect of fire hazards. 37. The Builder / Contractor / Professional responsible for supervision of work shall not shall not

materially and structurally deviate the construction from the sanctioned plan, without previous approval of the authority. They shall explain to the owner s about the risk involved in contravention of the provisions of the Act, Rules, Bye-laws, Zoning Regulations, Standing Orders and Policy Orders of the BBMP.

38. The construction or reconstruction of a building shall be commenced within a period of two (2) years from date of issue of licence. Before the expiry of two years, the Owner / Developer shall give intimation to BBMP (Sanctioning Authority) of the intention to start work in the form prescribed in Schedule VI. Further, the Owner / Developer shall give intimation on completion of the foundation or footing of walls / columns of the foundation. Otherwise the plan sanction deemed cancelled. 39.In case of Development plan, Parks and Open Spaces area and Surface Parking area shall be earmarked and reserved as per Development Plan issued by the Bangalore Development Authority. 40.All other conditions and conditions mentioned in the work order issued by the Bangalore Development Authority while approving the Development Plan for the project should be strictly adhered to

41. The Applicant / Owner / Developer shall abide by the collection of solid waste and its segregation as per solid waste management bye-law 2016.

42. The applicant/owner/developer shall abide by sustainable construction and demolition waste management as per solid waste management bye-law 2016. 43. The Applicant / Owners / Developers shall make necessary provision to charge electrical vehicles

44. The Applicant / Owner / Developer shall plant one tree for a) sites measuring 180 Sqm up to 240 Sgm b) minimum of two trees for sites measuring with more than 240 Sgm. c) One tree for every 240 Sq.m of the FAR area as part thereof in case of Apartment / group housing / multi-dwelling unit/development plan.

45.In case of any false information, misrepresentation of facts, or pending court cases, the plan sanction is deemed cancelled. 46.Also see, building licence for special conditions, if any.

Special Condition as per Labour Department of Government of Karnataka vide ADDENDUM (Hosadaagi Hoodike) Letter No. LD/95/LET/2013, dated: 01-04-2013 :

1.Registration of

Applicant / Builder / Owner / Contractor and the construction workers working in the construction site with the "Karnataka Building and Other Construction workers Welfare Board"should be strictly adhered to

2. The Applicant / Builder / Owner / Contractor should submit the Registration of establishment and list of construction workers engaged at the time of issue of Commencement Certificate. A copy of the same shall also be submitted to the concerned local Engineer in order to inspect the establishment and ensure the registration of establishment and workers working at construction site or work place. 3. The Applicant / Builder / Owner / Contractor shall also inform the changes if any of the list of workers engaged by him.

4.At any point of time No Applicant / Builder / Owner / Contractor shall engage a construction worker in his site or work place who is not registered with the "Karnataka Building and Other Construction workers Welfare Board".

Note :

1.Accommodation shall be provided for setting up of schools for imparting education to the children o f construction workers in the labour camps / construction sites.

2.List of children of workers shall be furnished by the builder / contractor to the Labour Department which is mandatory

3.Employment of child labour in the construction activities strictly prohibited. 4. Obtaining NOC from the Labour Department before commencing the construction work is a must.

5.BBMP will not be responsible for any dispute that may arise in respect of property in question. 6.In case if the documents submitted in respect of property in question is found to be false or fabricated, the plan sanctioned stands cancelled automatically and legal action will be initiated.

The plans are approved in			
the Assistant director of tow	vn planning (<u>WEST</u>) on date: <u>06</u>	/11/2020
the Assistant director of tow Vide Ip number :	BBMP/AD.COM./	WST/0456/20-	- <u>21</u> subject
to terms and conditions laid	l down along with th	is building plan	approval.

This approval of Building plan/ Modified plan is valid for two years from the date of issue of plan and building licence by the competent authority.

> Name : VEERESH ALADAKATTI Designation : Assistant Director Town Planning (ADTP) zation : BRUHAT BANGALORE MAHANAGARA PALIKE.. Date : 25-Nov-2020 17: 47:41

ASSISTANT DIRECTOR OF TOWN PLANNING (WEST BHRUHAT BENGALURU MAHANAGARA PALIKE

								SCALE :	1:100
		[Color Notes COLOR						
			PLOT BOU						
				ROAD D WORK (COVI					
			EXISTING	(To be retained)					
AR	EA STA	TEMENT (BBMP)	EXISTING	(To be demolish	,				
		DETAIL:			DATE: 08/09/2020)			
Aut	thority: E	BMP		Plot Use: R	esidential				
	/ard_No: MP/Ad.(21	Plot SubUs	e: Plotted Resi de	evelopment			
		Type: Suvarna Pary pe: Building Permis		_	one: Residential of No.: SITE NO S	()			
Nat	ture of S	anction: NEW		Khata No. (As per Khata Extr	ract): 9/1			
	cation: R					ty: 1ST CROSS, I 02. OLD WARD N			
	ne: Wes	e Specified as per 2 t	2.R: NA						
	ard: War nning Di	d-102 strict: 213-Rajaji Na	dar						
AR	EA DET							SQ.MT.	
Ν	ET ARE	A OF PLOT		(A) (A-Deductio	ons)			53.42 53.42	
С	OVERA	GE CHECK Permissible Cov	erage area (75.0	00 %)				40.07	
		Proposed Cover Achieved Net co	age Area (60.34	%)				32.24	
		Balance coverag	•	,				32.24 7.83	
F.	AR CHE	CK Permissible F.A.	R. as per zoning	regulation 201	5 (1.75)			93.49	
		Additional F.A.R Allowable TDR A	within Ring I an	d II (for amalga				0.00	
		Premium FAR fo	or Plot within Imp					0.00	
		Total Perm. FAR Residential FAR	, ,					93.49 85.68	
		Proposed FAR A Achieved Net FA	vrea					92.97	
		Balance FAR Are	```					92.97 0.52	
В	UILT UF	PAREA CHECK Proposed BuiltU	p Area					132.42	
		Achieved BuiltU	p Area					132.42	
Apr	oroval	Date : 11/06/20	20 6:12:54 F	PM					
•••	ment D								
-ayı									
S	r No.	Challan Number		Receipt lumber	Amount (INR)	Payment Mode	Transaction Number	Payment Date	Remark
	1	BBMP/7482/CH/1	8-19 BBMP/7	482/CH/18-19	1134	Online	11513301603	11/02/2020 5:56:13 PM	-
		No. 1		S	Head Scrutiny Fee		Amount (INR)	Remark -	
/									
		OWNER SIGNATU	ĴRE						
		OWNER' NUMBEF ROOPADE BANGALC	R & C E <mark>VI.B.V N</mark>	ON TA(0 9, 1ST	CT NUN C ross ,	IBER :			
	_	ARCHITI /SUPEF RAGHUT BCC/BL-3.	RVISÓR NO 294 ,	'S SI GUNAGA	GNATU		BAGAL, KO	DLAR	
				λ	aso	1	n		
	-	PROJEC PLAN SHC 9/1, 1ST C OLD WARI	WING TH ROSS, M	HE PROF IAGADI N	/IAIN ROA	D, BANGA			

Paymen

Sr No.	Challan	Receipt		
SENO.	Number	Number		
1	BBMP/7482/CH/18-19	BBMP/7482/CH/18-		
	No.			
	1			

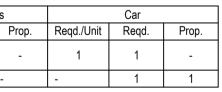
							SCALE :	1:100
	Color		NDEX					
	AB	UTTING F	ROAD					
			o be retained)	ERAGE AREA)				
EMENT (BBMP)	EX	ISTING (T	o be demolish					
· · · · ·				DATE: 08/09/2020)			
DETAIL: BMP			Plot Use: R	esidential				
om./WST/0456/20	-21		Plot SubUs	e: Plotted Resi de	evelopment			
Type: Suvarna Par pe: Building Permi	rvangi			one: Residential (ot No.: SITE NO 9	, ,			
anction: NEW	331011		Khata No. (As per Khata Extr	ract): 9/1			
NG-II					ty: 1ST CROSS, N 02. OLD WARD N			
e Specified as per	Z.R: NA							
-102 strict: 213-Rajaji Na	anar							
AILS:	ayai						SQ.MT.	
PLOT (Minimum) A OF PLOT			(A) (A-Deductio	ons)			53.42 53.42	
GE CHECK		(75.00	,					
Permissible Cov Proposed Cover	•	•	,				40.07 32.24	
Achieved Net co Balance covera	-	•	,				32.24 7.83	
CK	0		,		I		7.05	
Permissible F.A Additional F.A.F							93.49 0.00	
Allowable TDR	Area (60	% of Perr	n.FAR)				0.00	
Premium FAR fo Total Perm. FAI		•	ict zone (-)				0.00 93.49	
Residential FAR Proposed FAR	•	6)					85.68 92.97	
Achieved Net F	AR Area	` '					92.97	
Balance FAR A	rea (0.0'	1)					0.52	
Proposed BuiltU Achieved BuiltU	•						132.42 132.42	
	<i>p</i> / a ou						132.42	
Date : 11/06/20)20 6:1	2:54 PI	M					
etails								
Challan Number			ceipt mber	Amount (INR)	Payment Mode	Transaction Number	Payment Date	Remark
BBMP/7482/CH/1	18-19	BBMP/74	82/CH/18-19	1134	Online	11513301603	11/02/2020 5:56:13 PM	-
<u>No.</u> 1			S	Head Scrutiny Fee		Amount (INR)	Remark -	
OWNER SIGNAT OWNER ['] NUMBEI ROOPADI BANGALO	URE 'S 4 R 8 EVI.B	ADDI c C(RESS DNTA(with i ct num		MAIN ROA	۹D,	
		- /			eliei,	Bru		
ARCHIT /SUPEF RAGHU T BCC/BL-3	rvis N <mark>0</mark> 2	SOR 294, ('S SI Gunag/	GNATU		AGAL, KO	DLAR	
PROJEC PLAN SHO 9/1, 1ST C OLD WAR) WIN ROS	IG TH S, MA	IE PROF Agadi N	MAIN ROA	D, BANGA			
DRAW	ING	ΤΙΤΙ	LE :	1548888	3023-06-11	1-2020		

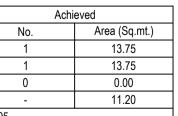
	. .						SCALE :	1:100
		Notes LOR II						
	A	BUTTING F	ROAD					
			WORK (COV	ERAGE AREA)				
			o be demolish	ned)				
TEMENT (BBMP)			VERSION I	NO.: 1.0.15 DATE: 08/09/2020)			
DETAIL:					-			
BIMP			Plot Use: R	esidential e: Plotted Resi de	avelonment			
Com./WST/0456/20 Type: Suvarna Par				one: Residential (· .			
/pe: Building Permi anction: NEW	ssion			ot No.: SITE NO 9				
			Locality / St		ty: 1ST CROSS, N			
e Specified as per	Z.R: NA	١	BANGALC	RE. WARD NO 1	02. OLD WARD N	<u>O 17. PID NO 17</u>	-23-9/1.	
d-102								
strict: 213-Rajaji Na	agar							
AILS: PLOT (Minimum)			(A)				SQ.MT. 53.42	
A OF PLOT			(A-Deductio	ons)			53.42	
GE CHECK Permissible Cov	/erage a	area (75.00) %)				40.07	
Proposed Cover Achieved Net co							32.24	
Balance coverage	-	,	,				32.24	
CK Permissible F.A	R as n	er zonina	regulation 201	5(175)			93.49	
Additional F.A.F	R within	Ring I and	II (for amalga				0.00	
Allowable TDR Premium FAR fo							0.00	
Total Perm. FA	R area (1.75)					93.49	
Residential FAR		%)					85.68 92.97	
Achieved Net Fa Balance FAR A		· ,					92.97	
AREA CHECK		,,,,,,,,,,,,,,,,,,,,,,,,,,,,,,,,,,,,,,,					0.52	
Proposed BuiltU Achieved BuiltU	•						132.42 132.42	
	p / 100						132.42	
Date : 11/06/20)20 6·	12·54 PI	М					
	20 0.	12.0411	VI					
)etails								
Challan Number			eceipt Imber	Amount (INR)	Payment Mode	Transaction Number	Payment Date	Remark
BBMP/7482/CH/1	8-19		82/CH/18-19	1134	Online	11513301603	11/02/2020	-
No.				Head		Amount (INR)	5:56:13 PM Remark	
1				Scrutiny Fee			-	
OWNER SIGNAT OWNER' NUMBEI BANGALO	ÚRI 'S EVI.E DRE	E ADD & C(3.V N(5.V N(50R	RESS ONTAC D 9, 1ST	WITH I CT NUM CROSS,	IBER : MAGADIN	Bru		
RAGHU T BCC/BL-3 PROJEC PLAN SHO 9/1, 1ST C OLD WAR	.6/E- T T DWIN ROS	3724/ ITLE NG TH SS, M/		POSED RE	ESIDENTIA D, BANGA			
DRAW	[NG	דודו	[_F ·	154888	3023-06-11	1-2020		

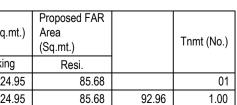
otes		SCALE :	1:100
		_	
OR INDEX			
TTING ROAD			
POSED WORK (COVERAGE AREA) TING (To be retained)		-	
TING (To be demolished)			
VERSION NO.: 1.0.15 VERSION DATE: 08/09/2020			
Plot Use: Residential			
Plot SubUse: Plotted Resi development			
Land Use Zone: Residential (Main)			
Plot/Sub Plot No.: SITE NO 9/1 Khata No. (As per Khata Extract): 9/1			
Locality / Street of the property: 1ST CRO BANGALORE. WARD NO 102. OLD WAR			
		25-5/1.	
		SQ.MT.	
(A)		53.42	
(A-Deductions)		53.42	
a (75.00 %)		40.07	
(60.34 %) ea (60.34 %)		32.24 32.24	
t (14.66 %)		7.83	
zoning regulation 2015(1.75)		93.49	
ng I and II (for amalgamated plot -) of Perm.FAR)		0.00	
in Impact Zone (-)		0.00	
75)		93.49 85.68	
1.74)		92.97	
1.74)		92.97 0.52	
		132.42	
		132.42	
:54 PM			
Receipt Amount (INR) Payment M	ode Transaction	Payment Date	Remark
Number Anount (NK) Payment N 3MP/7482/CH/18-19 1134 Online	Number 11513301603	11/02/2020	-
Head	Amount (INR)	5:56:13 PM Remark	
Scrutiny Fee		-	
GPA HOLDER'S			
GPA HOLDER'S			
GPA HOLDER'S DDRESS WITH ID			
DDRESS WITH ID CONTACT NUMBER			
DDRESS WITH ID CONTACT NUMBER		.D,	
		.D,	
DDRESS WITH ID CONTACT NUMBER		.D,	
DDRESS WITH ID CONTACT NUMBER V NO 9, 1ST CROSS, MAGAE	DI MAIN ROA	.D,	
DDRESS WITH ID CONTACT NUMBER	DI MAIN ROA	D,	
DDRESS WITH ID CONTACT NUMBER V NO 9, 1ST CROSS, MAGAE	DI MAIN ROA	D,	
DDRESS WITH ID CONTACT NUMBER V NO 9, 1ST CROSS, MAGAE	DI MAIN ROA	D,	
DDRESS WITH ID CONTACT NUMBER V NO 9, 1ST CROSS, MAGAE	DI MAIN ROA	D,	
DDRESS WITH ID CONTACT NUMBER V NO 9, 1ST CROSS, MAGAE	DI MAIN ROA		
DDRESS WITH ID CONTACT NUMBER V NO 9, 1ST CROSS, MAGAE (ENGINEER OR 'S SIGNATURE 94, GUNAGANTIPALLYA, MU	DI MAIN ROA		
DDRESS WITH ID CONTACT NUMBER V NO 9, 1ST CROSS, MAGAE	DI MAIN ROA		
DDRESS WITH ID CONTACT NUMBER V NO 9, 1ST CROSS, MAGAE (ENGINEER OR 'S SIGNATURE 94, GUNAGANTIPALLYA, MU	DI MAIN ROA		
DDRESS WITH ID CONTACT NUMBER V NO 9, 1ST CROSS, MAGAE (ENGINEER OR 'S SIGNATURE 94, GUNAGANTIPALLYA, MU	DI MAIN ROA		
DDRESS WITH ID CONTACT NUMBER V NO 9, 1ST CROSS, MAGAE (ENGINEER OR 'S SIGNATURE 94, GUNAGANTIPALLYA, MU	DI MAIN ROA		
DDRESS WITH ID CONTACT NUMBER V NO 9, 1ST CROSS, MAGAE CR S SIGNATURE 94, GUNAGANTIPALLYA, MU 724/20 TLE :	DI MAIN ROA	DLAR	
DDRESS WITH ID CONTACT NUMBER V NO 9, 1ST CROSS, MAGAE CENGINEER OR 'S SIGNATURE 94, GUNAGANTIPALLYA, MU 724/20 TLE : TLE : STHE PROPOSED RESIDEN	DI MAIN ROA	DLAR	
DDRESS WITH ID CONTACT NUMBER V NO 9, 1ST CROSS, MAGAE V NO 9, 1ST CROSS, MAGAE /ENGINEER OR 'S SIGNATURE 94, GUNAGANTIPALLYA, MU 724/20 TLE : S THE PROPOSED RESIDEN 6, MAGADI MAIN ROAD, BAN	DI MAIN ROA	DLAR	
DDRESS WITH ID CONTACT NUMBER V NO 9, 1ST CROSS, MAGAE CENGINEER OR 'S SIGNATURE 94, GUNAGANTIPALLYA, MU 724/20 TLE : TLE : STHE PROPOSED RESIDEN	DI MAIN ROA	DLAR	
DDRESS WITH ID CONTACT NUMBER V NO 9, 1ST CROSS, MAGAE V NO 9, 1ST CROSS, MAGAE /ENGINEER OR 'S SIGNATURE 94, GUNAGANTIPALLYA, MU 724/20 TLE : S THE PROPOSED RESIDEN 6, MAGADI MAIN ROAD, BAN	DI MAIN ROA	DLAR	
DDRESS WITH ID CONTACT NUMBER V NO 9, 1ST CROSS, MAGAE V NO 9, 1ST CROSS, MAGAE S, MAGADI MAIN ROAD, BAN	DI MAIN ROA	DLAR	

SHEET NO: 1

Block Land Use Block Structure Category Bldg upto 11.5 mt. Ht. R







01-45-09\$_\$KADRIPATHI :: A (A) with STILT, GF+2UF

This is system generated report and does not require any signature.